Emerging and Sustainable Cities Initiative (ESCI) Interamerican Development Bank

Helping growing intermediate cities in Latin America and the Caribbean to identify, sort and prioritize long term infrastructure and sustainability projects to improve the quality of life, employing a multidisciplinary and cross-sectional approach.







1. Challenges











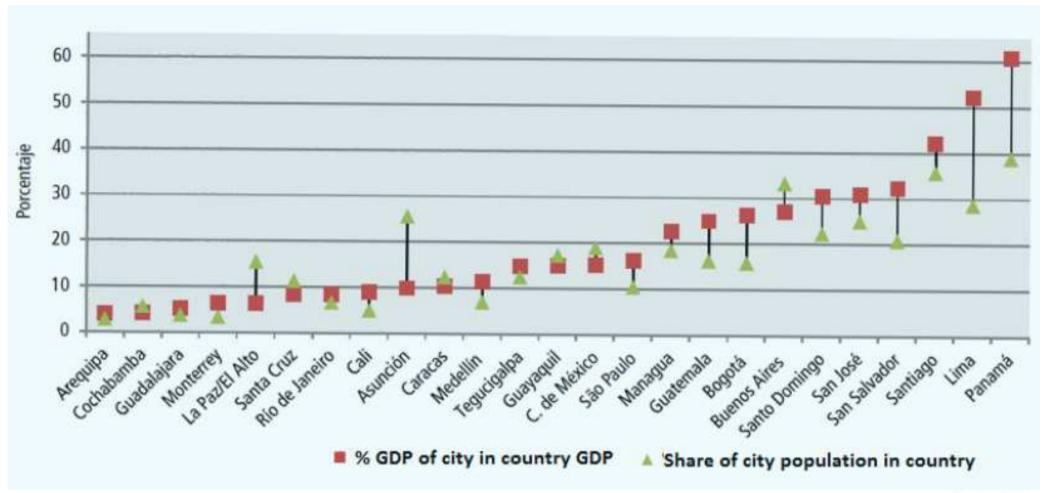






Why Cities?

Share of main cities' GDP in country GDP vs. demographic weight of the city





Latin America and the Caribbean High Urbanization Rate

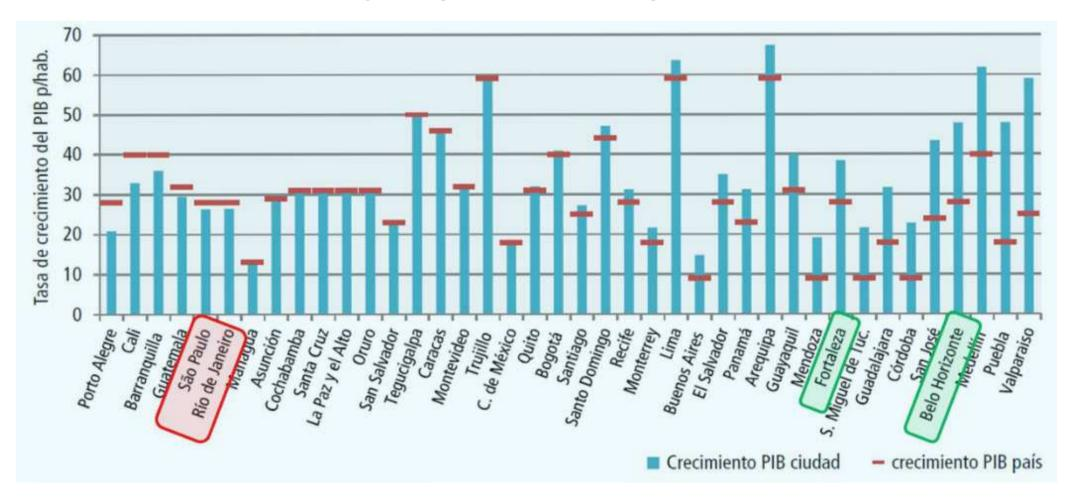
Population living in urban areas (%)






Intermediate cities are growing faster

City GDP growth vs national growth. 2010











Climate change

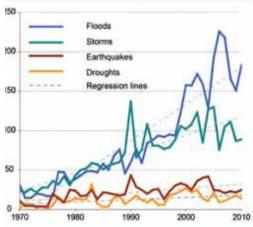
Mean temperatures will increase by between + 1°C / + 6°C *

*Climate and Development Challenge for LAC, Vergara et al. 2013

\$100 billion / year by 2050

*Economics of Climate Change in LAC, ECLAC-CEPAL 2010

Coastal and/or off-river cities do not have the necessary infrastructure to minimize natural disaster damages. Vulnerability in these cities to the future effects of climate change has significant impacts in their local economies.



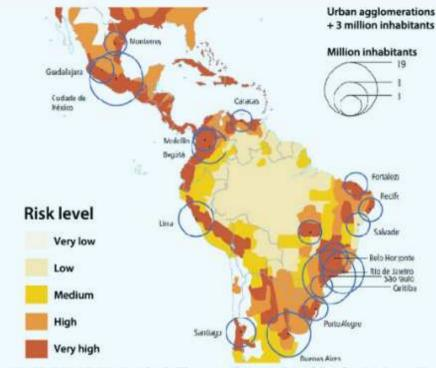
Number of recorded disasters. EMDAT-CRED



Tabasco's GDP hit by floods in 2007 and 2009. The cost of rehabilitation of damaged houses is estimated on \$ 753 million.

of urban population in Latin America and the Caribbean lives in low elevation coastal zones

Hurricanes, flood, earthquake and drought risks



UNEP-ECLAC 2010 - Vital Climate Change Graphics for LAC, p. 18



The flood in La Plata, Argentina in April 2013 was the result of extremely heavy rainfall.

Environmental Degradation





Wastewater: Less than 15% is treated before discharge

Solid Waste: proper final disposal < 50%. Only 2.2% is recycled

Air quality: Air quality exceeded the WHO maximum recommended level in 30 large and intermediate cities

Violence and Insecurity

Murder rate

LAC is the region with the highest murder rate in the world: 25 per 100,000 inhabitants. World: 7 per 100,000

Insecurity

41 of the 50 most dangerous cities in the world are located in Latin America and the Caribbean.

Crime and violence: an expensive problem

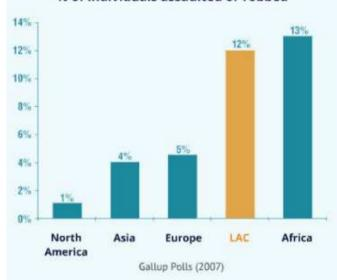
Uruguay: Costs associated with crime make up 3.1% of GDP.

Mexico: Violence rises unemployment and leads to businesses closure.

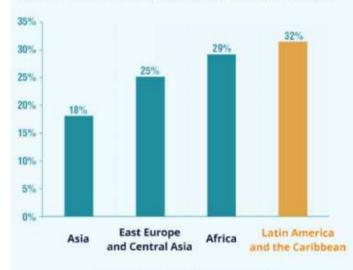
Brazil: Crime decreases homes value.

Victims

% of individuals assaulted or robbed



% of firms with losses due to theft and vandalism



Enterprise Surveys, The World Bank (2010)

Inequality and Poverty





Informal housing: 32% of urban population lives in informal housing areas

Poverty: 66% of the poor live in cities. 57% are employed in the informal sector

Inequality: Overall, cities in the region are the most unequal cities of the world (UN Habitat 2012)



2. Response







Technical assistance program that provides direct support to local governments in their sustainable development plans and execution.

Multidisciplinary approach, 3 pillars of sustainability:



Environmental sustainability and climate change

Environmental management and local pollution control, climate change mitigation, vulnerability reduction and adaptation measures.



Urban sustainability

City's design and footprint, distribution of urban services, efficiency, transport network, economic competitiveness and public safety.



Fiscal sustainability and good governance

Ability of local governments to prioritize and finance investments, services, control expenditures and debt, make decisions in a transparent manner.

ESCI focuses on

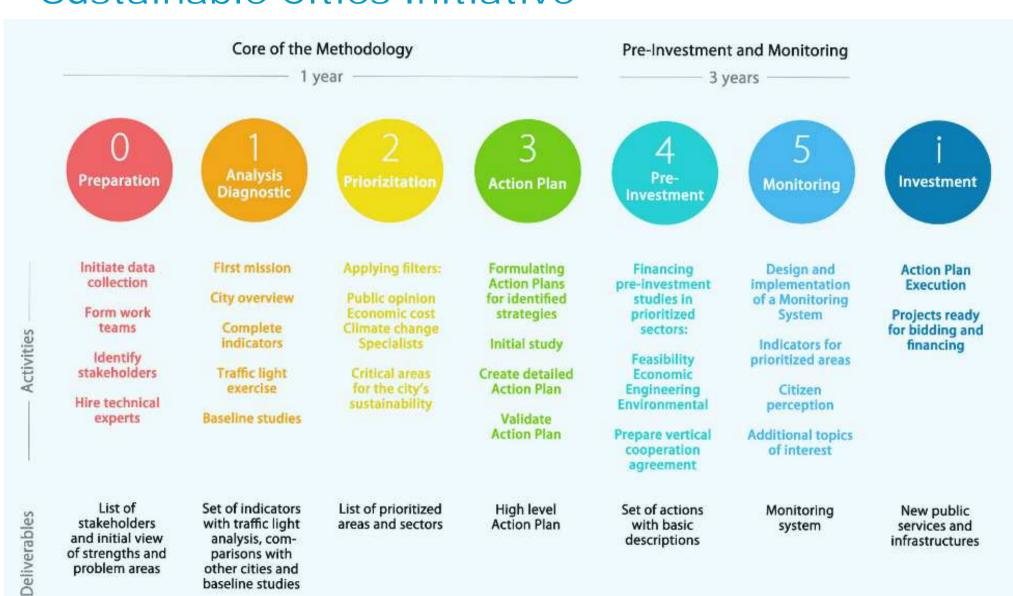
intermediate size emerging cities



44 4 100.000 - 2 million




Implementation of the Emerging and Sustainable Cities Initiative





Initiate data collection



Form work teams



Identify stakeholders



Phases of a city in ESCI




2 3



Hire technical experts





Phase 1 Analysis Diagnostic

First mission and city overview



Indicators and traffic light exercise

3 dimensions of sustainability

26 topics and areas

150+ indicators



Baseline studies



Mitigation of GGE



Disaster risk and climate changevulnerability reduction



Development of the urban footprint

Phases of a city in ESCI





2 3 4 5

Additional baseline studies



Urban mobility



Solid waste




Energy



Public safety



Urban life (walk-, bike-)



Deliverables: Set of indicators with traffic light analysis, comparisons between cities and baseline studies.



Phases of a city in ESCI





i

Public opinion filter



75%

rive que la escasez de agoa podría ser un problema de la cauda en el corria plano, y cres cue hay que hacer un tion más efficiente del recurso.



40%
no concurre a especies
recresitivos públicos de su bernia.
Mas del 50% de los encuescados.
Ono que acido especies sentiresgumos.



86%

no se siente seguro
caminantia de noctie.
Un 75% cros que au barrin
es más inseguro alteria que
hase un año.

Economic cost filter



Climate change filter



Specialists filter



Deliverables: List of prioritized areas and sectors.











i

Formulating action plans for identified strategies



Initial study



Create detailed Action Plan



Validate Action Plan




Deliverables: High level Action Plan per city.



Feasibility and economic impact







Engineering



Phases of a city in ESCI









Prepare vertical cooperation agreement



Deliverables: Set of detailed actions with basic descriptions.



Phases of a city in ESCI











Design and implementation of a monitoring system



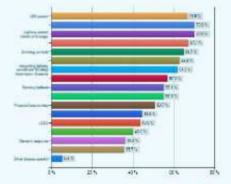
Indicators for prioritized areas



Citizen perception



Additional topics of interest



Deliverables: Monitoring system.







Phases of a city in ESCI













Projects ready for bidding and financing



Water Treatment



Renewable Energy + Energy Efficiency



Public Transportation



Solid Waste Management



Strategic Partnerships







Local Development Institutions







Universities and Institutes



Institute of Technology Zurich




































Donors


























Switzerland (in process)



Private Sector



















3. Cities





ESCI Program



Status of the program







population 215,000





Ceartal city surrounded by

La Paz, BCS



LIEBAN FOOTPRINT



VULNERABILITY ANALYSIS

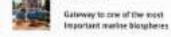
to the second second













mountains

Dry simute

Isolated from the sest of the country (read and electricity connection)

Highly polluting electricity production

High risk that in the next two decades its water sources will be





Santa Ana

El Salvador

RESTORATION OF THE HISTORIC CITY CENTER

Comprehensive recovery and economic use strategy



Action Plan

population 290,000

Transportation study, new pedestrian areas, signage and public spaces

Heritage management

Instalation of surveillance equipment, lighting and public WI-FI







2011









MOBILITY

Study to improve the city's transportation system















Action Plan

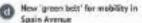
PLANTS MINVEDAG UNDANA BUDTENING DE LA COURSE DE YOURLES THE CO. TO



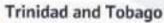
















Action Plan



Port of Spain

URBAN RENEWAL

Strategic Urban Actions for East PoS Master Plan








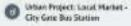




























Cochabamba

STRATEGIC URBAN ACTIONS

- Urban Mobility Master Plan
- Rocha River: Sanitation and Urban Regeneration
- Health Center, Youth at Risk, Child Development
- **Urban Equity and Gender**













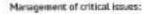
population 1.3 million (metro 2.2 million)



Action Plan

CONNECTIVY

Integrated Operatios and Control Center



- Municipal transportation
- Public safety
- Prevention and management of natural disasters



Korea Research Institute for Human Settlements





Argentina

ETH zarios



population 615,000



Action Plan

Strategic partnership:

Gehl Architects



Montevideo

URBAN RENEWAL

Integrated Intervention Plan in Casavalle



Action Plan

Renewing degraded areas improving road connectivity and sidewalks

Developing new connections and environmental improvements





Uruguay



























PROMOTING PUBLIC LIFE AND

SUSTAINABLE MOBILITY



Colombia



population 510,000 (metro: 1.2 million)



Action Plan

SOLID WASTE

Integrated solid waste management

Bucaramanga

Recycling education



Strategic

partnership







Colombia



population 1.2 million (metro: 2.1 mm)



Action plan



Barranquilla

URBAN RENEWAL

Land Use Planning Program

Renewal of the Historic Center 'Paseo La Magdalena"









Colombia

WATER AND

SANITATION



population 440,000



Action Plan









Colombia



population 575,000



Action Plan



Strategic partnership



MOBILITY MASTER PLAN

Active Routes Project (University)


Support alternative transportation including SITP

Sustainable Road Corridors Program









Strategic partnership





Emerging and Sustainable Cities Initiative (ESCI)

Helping growing intermediate cities in Latin America and the Caribbean to identify, sort and prioritize long term infrastructure and sustainability projects to improve the quality of life, employing a multidisciplinary and cross-sectional approach.



